

East Anglia TWO Offshore Windfarm

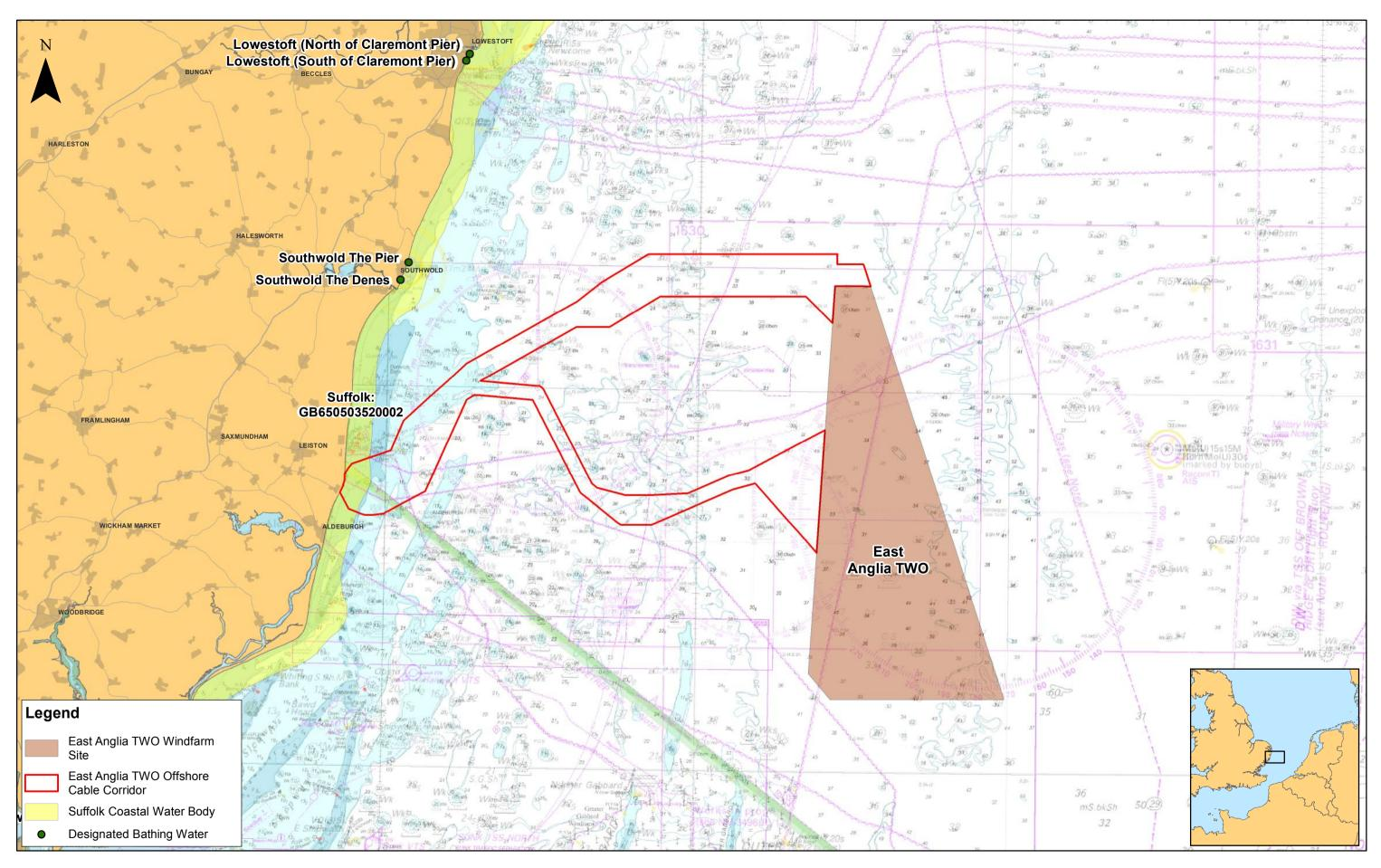
Chapter 8 Marine Water and Sediment Quality

Figures

Preliminary Environmental Information Volume 2

www.scottishpowerrenewables.com

This page is intentionally blank



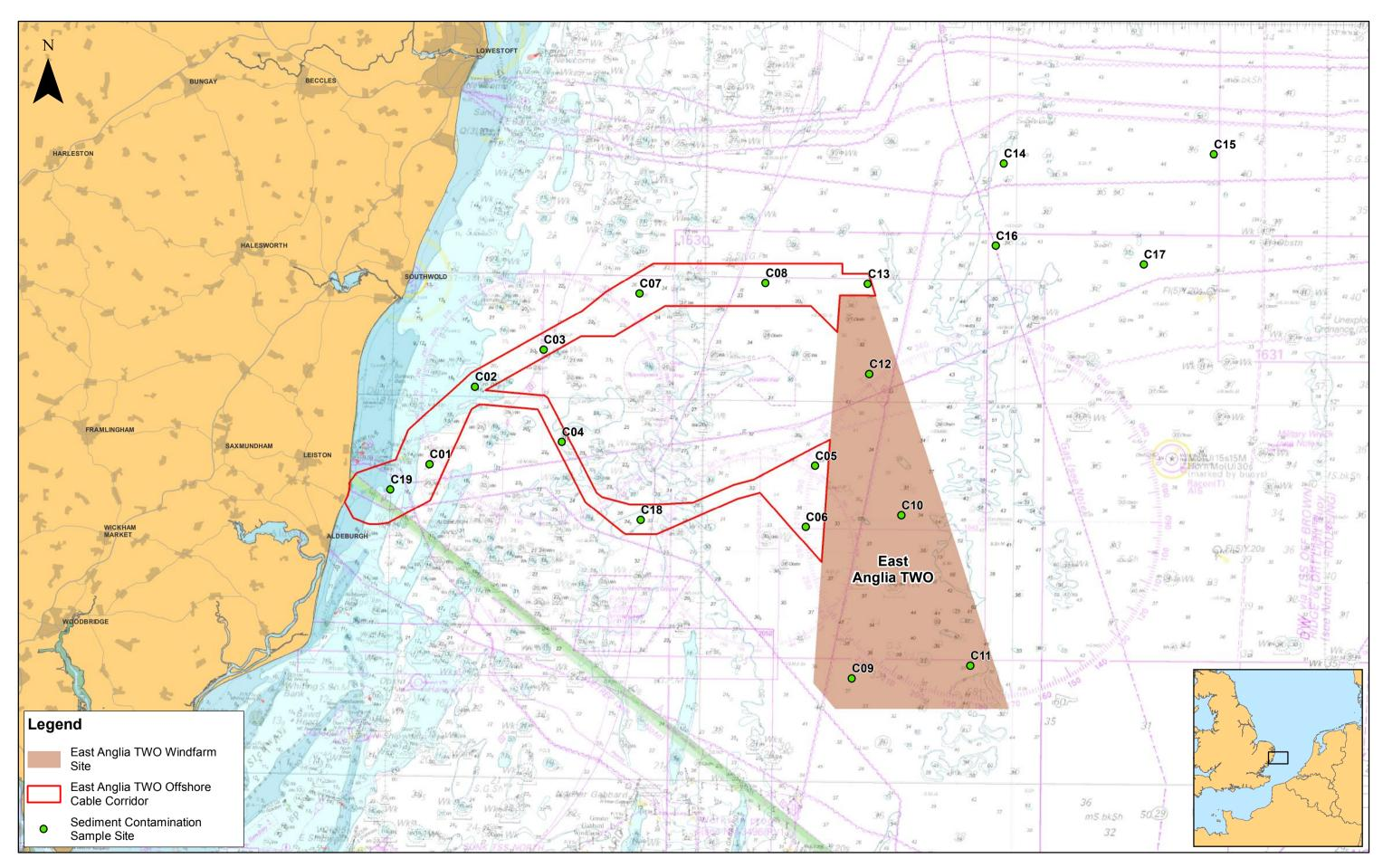
							1:250,000	East Anglia
	2	07/11/2018	FC	Second Issue.	Prepared:	FC	Scale @ A3 0 2.5 5 10	•
SCOTTISHPOWER	1	24/08/2018	FC	First Issue.	Checked:	RZ	Source: © Environment Agency, 2018. © The Crown Estate, 2018. Charts from MarineFIND.co.uk Licence No EX001-0645-MF0095. Not to be used for navigation. This may has been produced to the latest known information at the time of issue, and has been produced for your information only.	Designated Ba
RENEWABLES	Rev	Date	Ву	Comment	Approved:	סס	This may have been pooled of the anticipation into intended a first time of base, and induced to your maintain of your maintain of your maintain of the second of the seco	Framework Dir

ia TWO

Bathing Waters ar Directive Water Bo

D:Box Sync\PB4842 EA 1N and 2\PB4842 EA 1N and 2 Team\E. TECHNICAL DATA\E03 GIS\EA2\Figures\PEIR\Chapter_8_Water&SedimentQuality\Fig_8_1_EA2_BathingWatersWFD_RH_20180824.mxd

	Drg No	EA1N-EA2-DEV-	DRG-IBR-00TBC177
and Water	Rev	2	Datum:
ind Water Bodies	Date	07/11/18	WGS 1984 Projection:
JULIES	Figure	8.1	Zone 31N

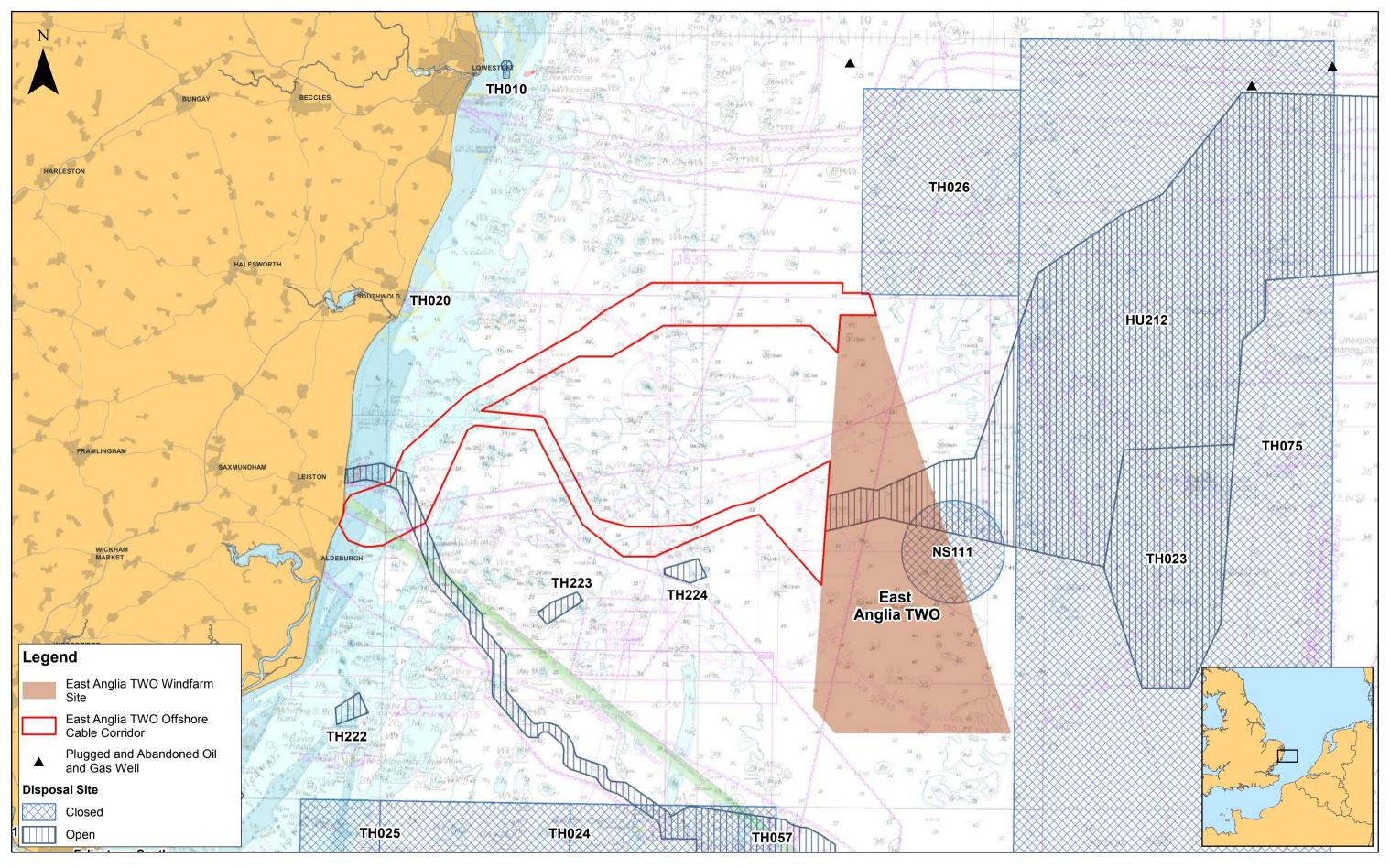


							1:250,000 Km	East
	2	07/11/2018	FC	Second Issue.	Prepared:	FC	Scale @ A3 0 2.5 5 10	
SCOTTISHPOWER	1	24/08/2018	FC	First Issue.	Checked:	RZ	Source: © Bibby Offshore, 2018. © The Crown Estate, 2018. Charts from MarineFIND.co.uk Licence No EX001-0645-MF0095. Not to be used for navigation. This may has been produced to the latest known information at the time of issue, and has been produced for your information only.	Loca
RENEWABLES	Rev	Date	Ву	Comment	Approved:	-		Sites

East Anglia TWO Location of Sediment Contami Sites

D:Box Sync/PB4842 EA 1N and 2\PB4842 EA 1N and 2 Team\E. TECHNICAL DATA\E03 GIS\EA2\Figures\PEIR\Chapter_8_Water&SedimentQuality\Fig_8_2_EA2_SedimentContamination_RH_20180711.mxd

	Drg No	EA1N-EA2-DEV-DRG-IBR-00TBC178		
inction Comple	Rev	2	Datum:	
nination Sample	Date	07/11/18	WGS 1984 Projection:	
	Figure	8.2	Zone 31N	



							1:250,000	Km		East Anglia TWO
	2	07/11/2018	FC	Second Issue.	Prepared:	FC	Scale @ A3	0 2.5 5 10		•
SCOTTISHPOWER	1	24/08/2018	FC	First Issue.	Checked:	RZ	Source: © UK Oil and Gas Ltd used for navigation.	2018. © Cebas, 2018. © The Crown Estate, 2018. Charts from MarineFIND.co.uk Licence		Location of Disposal Sites, Oil a
RENEWABLES	Rev	Date	Ву	Comment	Approved:	PP	Please consult with the SPR C To the fullest extent permitted	the latest known information at the time of issue, and has been produced for your inform shore GIS team to ensure the content is still current before using the information contain law, we accept no responsibility or liability (whether in contract, tort (including negligenc lation contained in the map and shall not be liable for any loss, damage or expense caus	ained on this map. ance) or otherwise in respect of any	

D.Box Sync\PB4842 EA 1N and 2\PB4842 EA 1N and 2 Team\E. TECHNICAL DATA\E03 GIS\EA2\Figures\PEIR\Chapter_8_Water&SedimentQuality\Fig_8_3_EA2_DisposalSitesOilGasWells_RH_20180711.mxd

	Drg No	EA1N-EA2-DEV-DRG-IBR-00TBC179		
	Rev	2	Datum:	
il and Gas Wells	Date	07/11/18	WGS 1984 Projection:	
	Figure	8.3	Zone 31N	

This page is intentionally blank